

















Regional Training Workshop on Pacific Tsunami Warning Center Enhanced Tsunami Products for ICG/CARIBE EWS 31 October – 02 November, 2017 Cartagena, Colombia

2.1 Responding Rapidly and Effectively: Tsunami Warning and Emergency Response Requirements and Timelinedriven SOPs

Christa von Hillebrandt-Andrade

NOAA-NWS Caribbean Tsunami Warning Program

Early Warning is part of Preparedness

Disaster Risk Reduction

Mitigation

Preparedness

Planning & regulations

Technical Measures (walls, bldgs) Awareness & education

Contingency Plans

Early Warning

Actions in response to the warnings: Evacuation...



Response

Response to the disaster

Intervention: Search & Rescue

Humanitarian Affairs

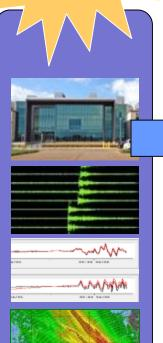
Reconstruction & Rehabilitation

Focus on SOP Strengthening

EQ

End-to-End Tsunami Warning

Tsunami



Country
Alert System





Emergercy Alert System & Mass Media

TWC - Science

Intl / Natl

DMO – Public Safety Evacuate / All-Clear

Natl / Local Govt



ITIC, SeismicReady Consulting 2009 after Japan Cabinet Office 2005



UNESCO/IOC-NOAA
International Tsunami Information Center

Effective Tsunami Warning

- 2 Essential Stakeholders
 - Both must work closely together.
- NATIONAL TSUNAMI WARNING CENTER
 - ISSUES WARNING
 - Assess and confirm dangerous tsunami
- NATIONAL / LOCAL DISASTER MANAGEMENT
 - RECEIVES WARNING
 - Assess threat to coastal community
 - Inform community/public what to do (Evacuate, All-Clear safe-to-return)

Taking Action – Timely Warnings

- Goal:w/o confusion
- Requirements:
 - Know what to do
 - Develop TWC and TER / DMO SOPs
 - Practice
 - Test Communications end-to-end
 - Conduct Drills since tsunamis are infrequent



SOP Definition

"A description and procedure on agreed steps by institutions used in coordinating who, what, when, where and how for tsunami early warning and response"

Stakeholder Coordination is Essential

Warning Center

TSUNAMI COORDINATION COMMITTEE

- Hazard & Risk Assessment
- Warning Coordination
- Preparedness & Mitigation

Emergency Management Agencies

Science Institutions

Civil Society & NGOs

- Community organizations (social, gender, cultural, age, language, religious ...)
- Trade, business organizations
- Disaster response & relief

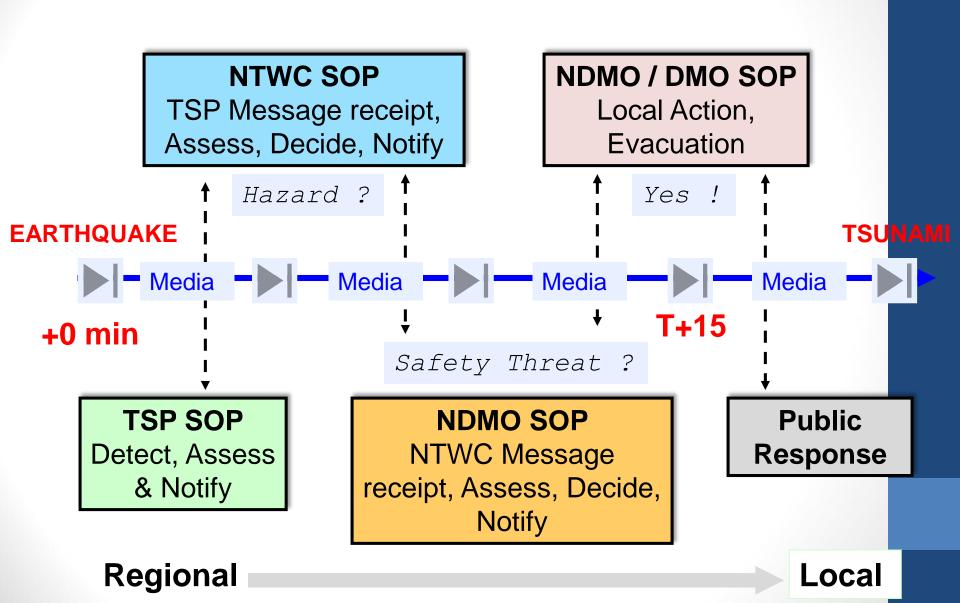
Government Agencies:

- Planning & Development
- Transportation
- Health & Education
- Coastal Management
- Social Services

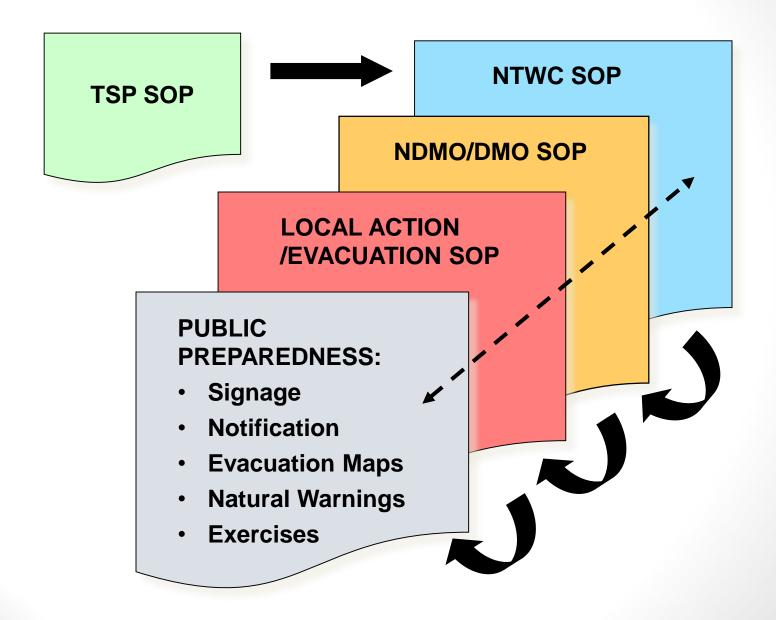
Other:

- Media
- Utilities
- Tourism
- International Agencies

End-to-End Warning and Response



Tsunami Warning SOPs are coherent



Tsunami Warning SOPs are timeline-driven

TSUNAMI ACTION TIME LINE	TIME min after EQ	OBSERVATION	ACTION PTWC	ACTION NTWC	ACTION NDMO / Local Auth	
	0	Strong ground shaking locally				
	1-5		Alarm triggers			
	5-15	Tsunami might come	Msg 1	Alarm CISN triggers		
	15-30		Msg 2 Forecast	WARNING	EVACUATIO	DN.
	30-60	Tsunami confirmed	Msg 3 SL obs	Confirm Dangerous Tsunami		
	1-2+ hrs		Msg 4+ SL obs	Monitor and report SL obs		
	2-8+ hrs	Dangerous waves stop	Msg 5+ Last Msg	CANCEL WARNING	Search an	nd
	3+ hrs	Safe to Return			ALL-CLE	AR

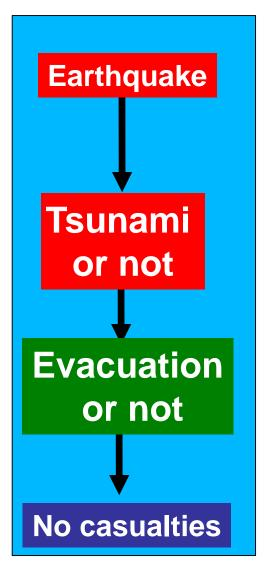
Effective Warnings: Practice SOPs

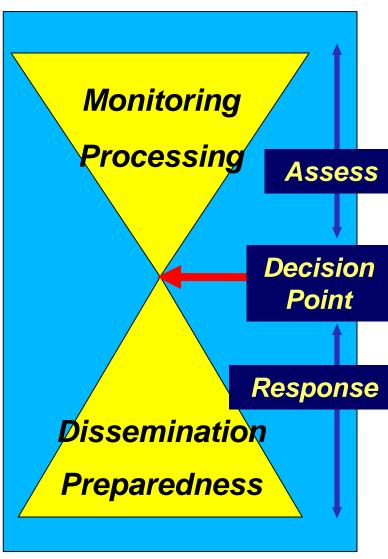
A perfect warning will be useless if people do not know what to do in case of an emergency



Tsunami Early Warning: Science and Public Safety

























Regional Training Workshop on Pacific Tsunami Warning Center Enhanced Tsunami Products for ICG/CARIBE EWS 31 October – 02 November, 2017 Cartagena, Colombia

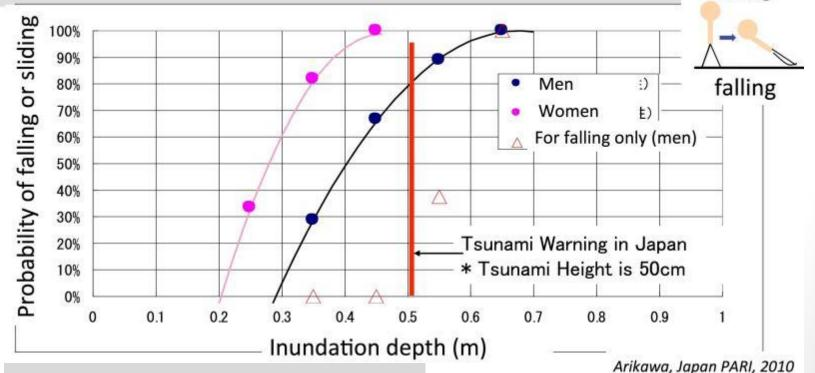
2011 Great East Japan Tsunami Warning and Human Response

Facts

- **Timely NTWC Warning,** incl wave forecast 3+ m but was underestimate => 1st message most critical
- Small waves can be dangerous Laboratory expts show waves 30 cm flow depth cause people to lose balance / cars to float
- Swift-moving waves are dangerous especially later waves as debris-laden rivers and/or walls of water.
- Most people evacuated. Some did not. Only 5% died, nonetheless, it was $\sim 18,000$

Flow Depth – Human


Preliminary Results:
Probability of falling or sliding
=> lose balance at 0.3 m (1 ft) depth



sliding

Velocity > 2-3 m/s (7-11 km/hr, 4-7 mph)

Onagawa, Miyagi Pref.

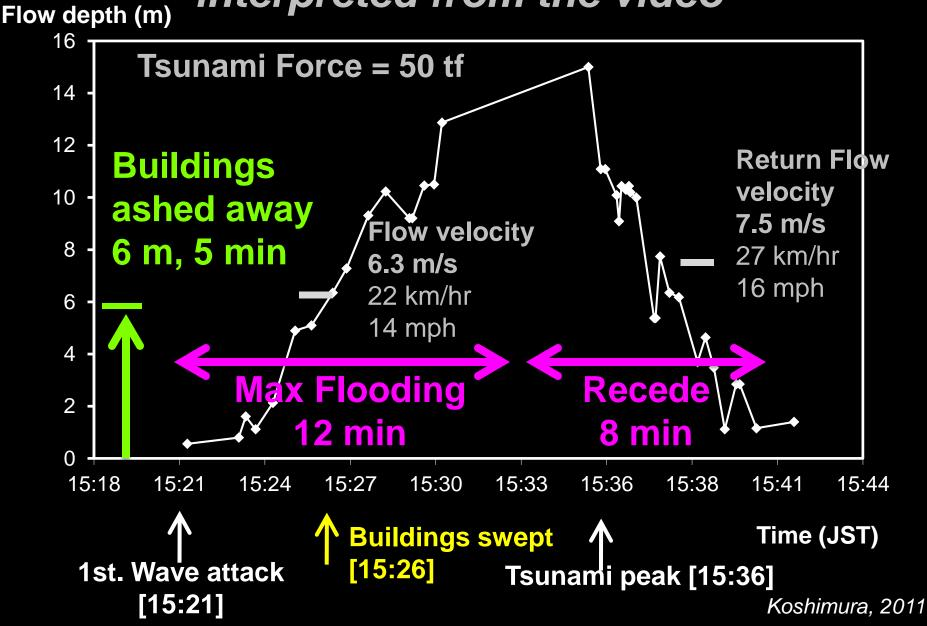


www.town.onagawa.miyagi.jp:

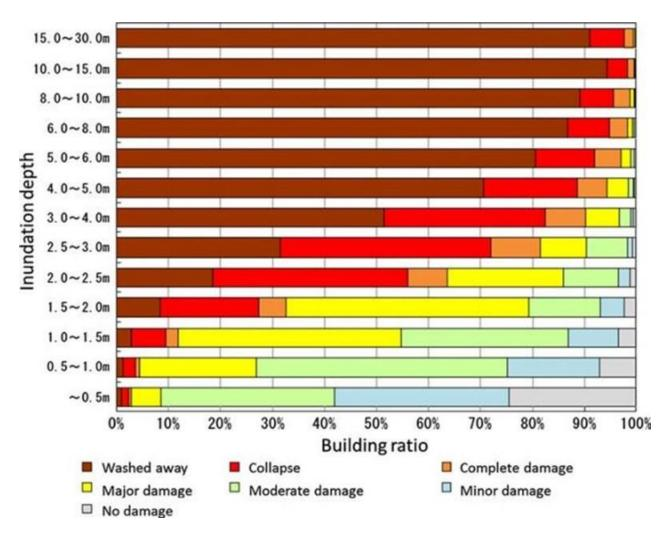
Fatality: 455, Missing: 739 (Pop.10,010). 12% of population were killed or missing. Destroyed houses/buildings: 4432. 70% of houses in town was severely damaged.



Time series of tsunami inundation interpreted from the video



Flow Depth - Building Damage



11 March 2011 Data: Fig. 2 Distribution of the total 251,301 building data surveyed by MLIT (2012) Ministry of Land, Infrastructure and transportation (MLIT): Survey of tsunami damage condition: http://www.mlit.go.jp/toshi/toshi-hukkou-arkaibu.html. Accessed 4 July 2012

Tsunami Impact - summary

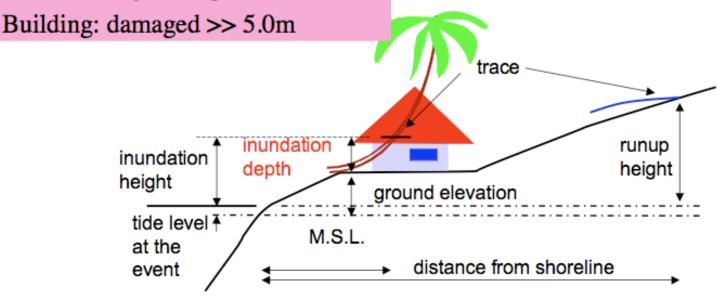
Criteria to estimate damage by tsunamis

Inundation depth

Human: killed >> 50cm

House: partially damaged >> 1.0m

totally damaged >> 2-3.0m



Expect Fast Flooding - Have a Plan



Sendai, Japan, March 11, 2011



















Regional Training Workshop on Pacific Tsunami Warning Center Enhanced Tsunami Products for ICG/CARIBE EWS 31 October – 02 November, 2017 Cartagena, Colombia

Thank You

Christa von Hillebrandt-Andrade

NOAA-NWS Caribbean Tsunami Warning Program