
# ST. KITTS AND NEVIS TSUNAMI WARNING FOCAL POINT

Presented by

Supt. Lyndon David


Tsunami Warning Focal Point Coordinator

6 August 2023



#### **INTRODUCTION**

- Constitutionally my country has four (4) names: Saint Kitts and Nevis, The Federation of St. Kitts and Nevis, St. Christopher and Nevis, and the Federation of Saint Christopher and Nevis.
- An island nation with two islands in the West Indies that are a part of the Lesser Antilles' Leeward Islands chain.
- The smallest sovereign Federation in the world covering 261 square kilometers.
- King Charles III is head of state who is represented by a Governor General..
- The only country that has sovereign federation in the Caribbean.



#### **INTRODUCTION**

The capital is Basseterre which is situated on St. Kitts.

The primary port for cargo and passenger entry is Basseterre. Across a narrow channel known as The Narrows, Nevis, a smaller island, is located about 3 kilometers (2 miles) southeast of Saint Kitts.



#### **INTRODUCTION**

- Focal point information
  - In 2016, St. Kitts and Nevis obtained Tsunami recognition due to hard work done by NEMA and it associated partners.
  - In 2021, St. Kitts and Nevis was recertified.



### **BRIEF HISTORY**

The first British colony in the Caribbean was established in 1623 on what is now Saint Kitts and Nevis.

1623

The two-island federation and the United States have had cordial diplomatic ties ever since Saint Kitts and Nevis gained independence in 1983.


1983

#### 1967

Saint Kitts and Nevis, along with Anguilla, became a self-governing state in association with Great Britain in 1967, ending centuries of British and French colonial rule.

#### **CULTURE**

- The West African traditions of the slave population imported during the colonial era are responsible for the culture of St. Kitts and Nevis.
- The native Caribs protected their homeland by attacking the colonies.
- The British took over St. Kitts and Nevis by 1782 and remained in charge until independence in 1983.
- On St. Kitts, Carnival is in full swing during the holiday season.
- Mid-December sees the opening gala, and festivities continue until New Year.



#### LANGUAGE

- Only English is used in official documents.
- People in Saint Kitts and Nevis speak a variant of Creole English known as Saint Kitts Creole (Dialect).
- The accent used in the islands has a West Indian inflection.

#### **GEOGRAPHY**

- St. Kitts and Nevis has a landmass of 270 square kilometers.
- St. Kitts, the larger island, measures 180 square kilometers and is situated at latitude 17.30 N and longitude 62.80 W.
- Nevis is 93 square kilometers and is situated 3 kilometers south-east of St. Kitts at latitude 17.10 North and longitude 62.35 West.

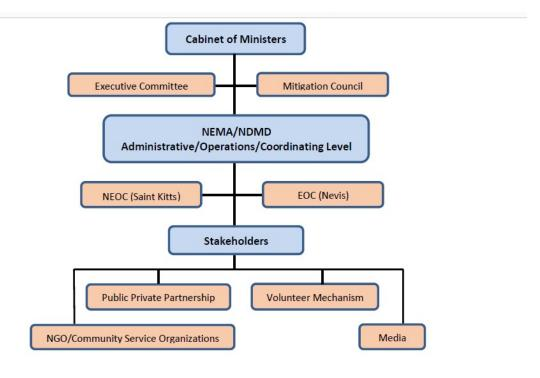
#### MAP OF ST. KITTS AND NEVIS



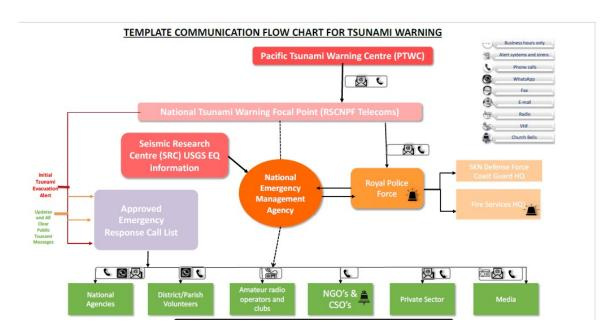
## CONCISE INFORMATION

Official Name	Federation of Saint Christopher and Nevis
Capital	Basseterre
Population	48300
Area	261 km²
Currency	East Caribbean Dollar
Religion	Protestant
Language	English
Major Cities	Basseterre, Cayon, Charlestown


ST. KITTS AND
NEVIS NATIONAL
EMERGENCY
COORDINATION
AND
MANAGEMENT































#### **END**

• Thank you very much for your attention.

•QUESTIONS?